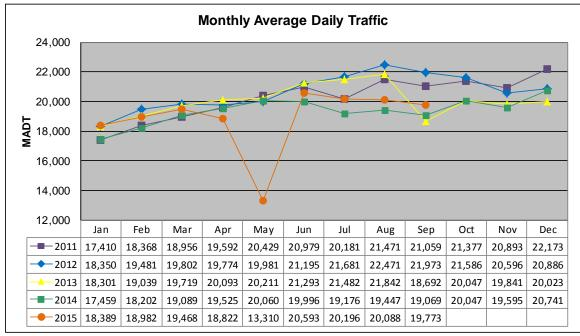
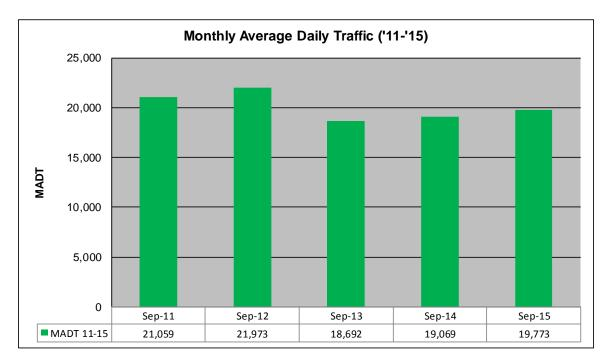
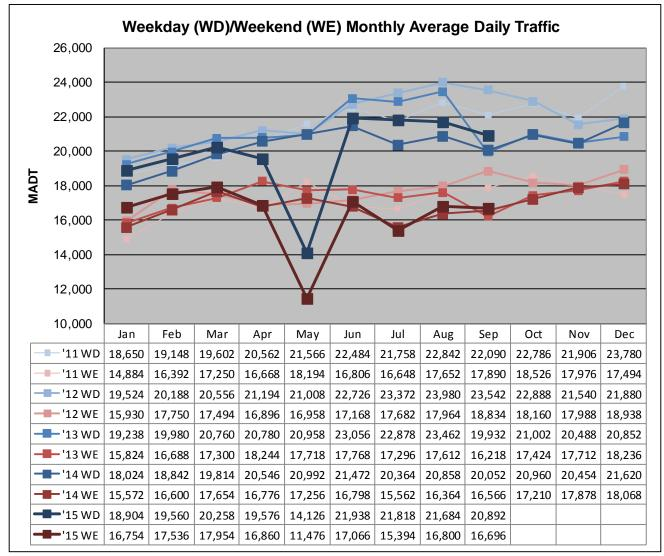
MONTHLY REPORT, STATION NO. 464 (ATR) SEPTEMBER 2015

Station N	Measurement: V	OLUME/SPEED/C	LASS
Route: CSAH 20	Route Direction: E/W		Lanes: 4
County: Ramsey		Closest City: Maplewood	
Fur	nctional Class: U	rban Minor Arterial	
Loca	ation: E OF TH6	1 IN MAPLEWOO)
Ref Post: 000+00.870	True Mile: 8.986		Sequence No. 9912
Volume: 593,182		MADT: 19,773	
Weekday (M-F) MADT: 20,892		Weekend (Sa-Su) MADT: 16,696	



Note: Decrease in traffic September 2013 and April/May 2015 due to construction on TH 61





Note: 'Weekday' defined as Monday-Friday, 'Weekend' defined as Saturday-Sunday

