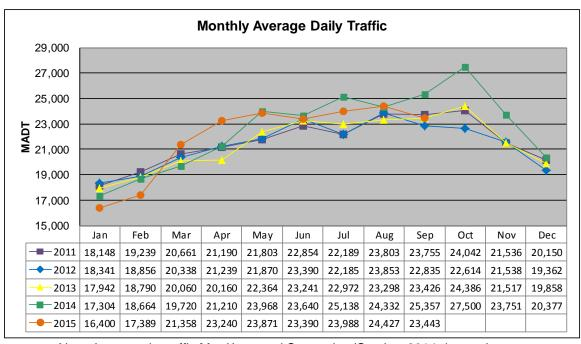
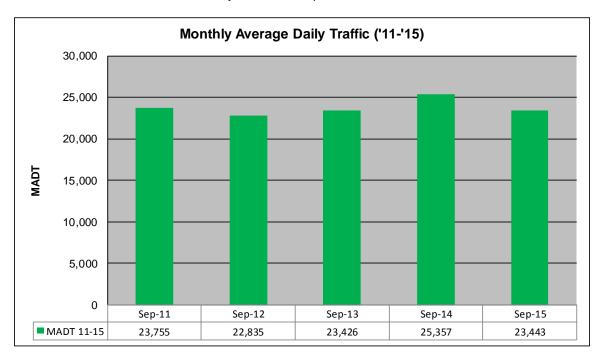
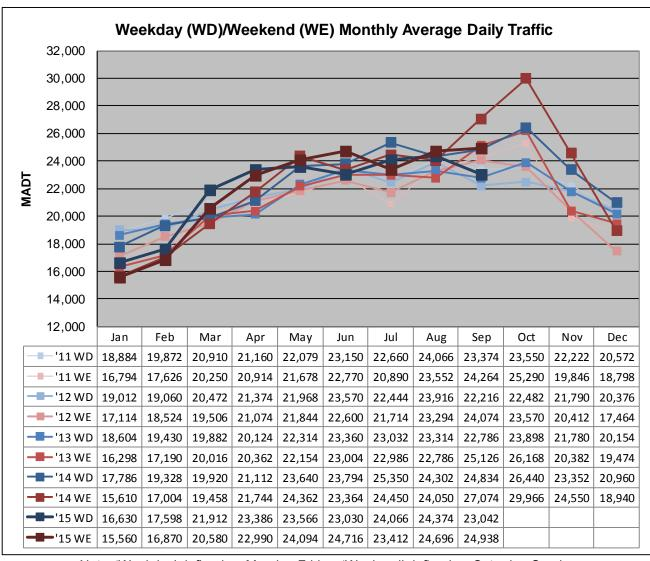
## MONTHLY REPORT, STATION NO. 353 (ATR) SEPTEMBER 2015

Station Measurement: VOLUME/SPEED/CLASS			
Route: TH 169	Route Direction: N/S		Lanes: 4
County: Scott		Closest City: Jordan	
Functional Class: Rural Principal Arterial - Other			
Location: W OF CR59 (DELAWARE AVE), W OF JORDAN			
Ref Post: 096+00.670	True Mile: 96.198		Sequence No. 6788
Volume: 703,276		MADT: 23,443	
Weekday (M-F) MADT: 23,042		Weekend (Sa-Su) MADT: 24,938	



Note: Increase in traffic May/June and September/October 2014 due to detours





Note: 'Weekday' defined as Monday-Friday, 'Weekend' defined as Saturday-Sunday

