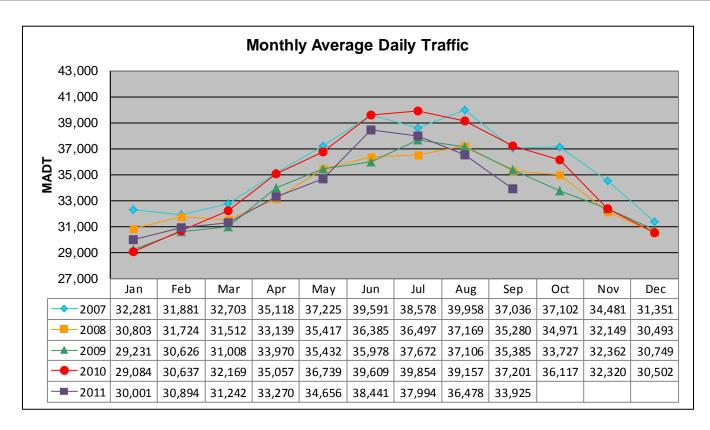
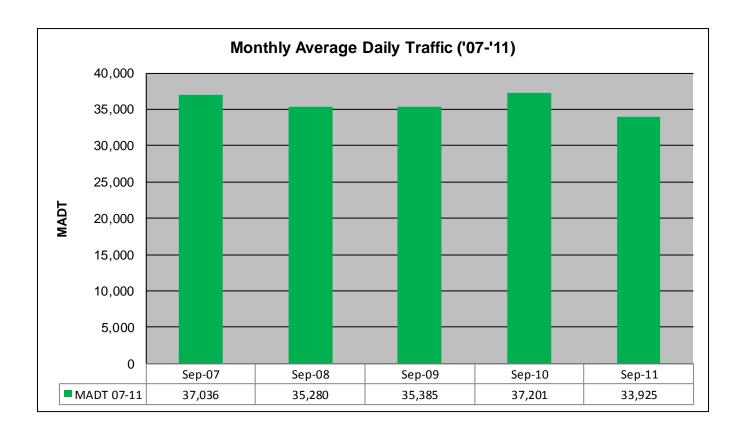
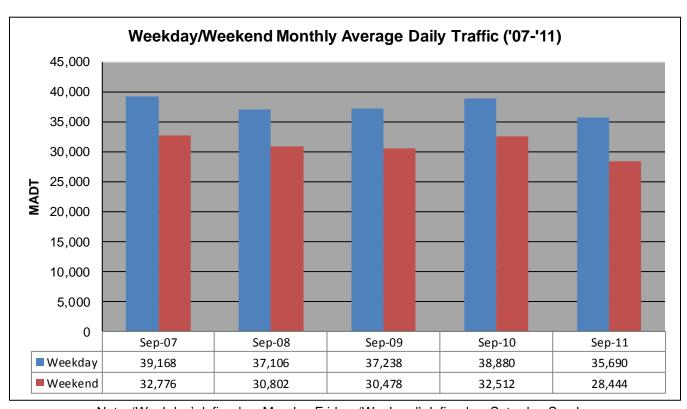
MONTHLY REPORT, STATION NO. 352 (ATR) SEPTEMBER 2011

Station	Measurement: V	OLUME/SPEED	/CLASS	
Route: TH 10	Route Direction: E/W		Lanes: 4	
County: Anoka			Closest City: Ramsey	
Functional Class: Urb	an Principal Arte	rial - Other Free	ways or Expressways	
Location: SE	OF MSAS112 (1	53RD AVE NW)	IN RAMSEY	
Ref Post: 218+00.450	True Mile: 220.364		Sequence No. 6790	
Volume: 1,017,759		MADT: 33,925		
Weekday (M-F) MADT: 35,690		Weekend (Sa-Su) MADT: 28,444		







Note: 'Weekday' defined as Monday-Friday, 'Weekend' defined as Saturday-Sunday