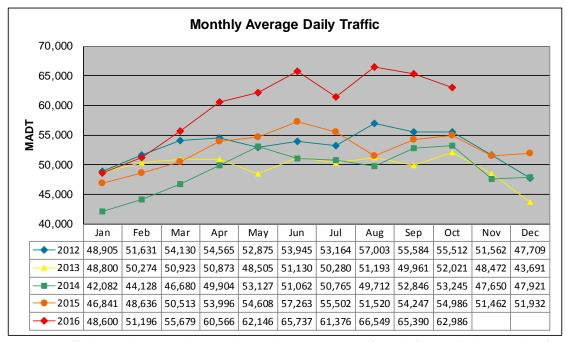
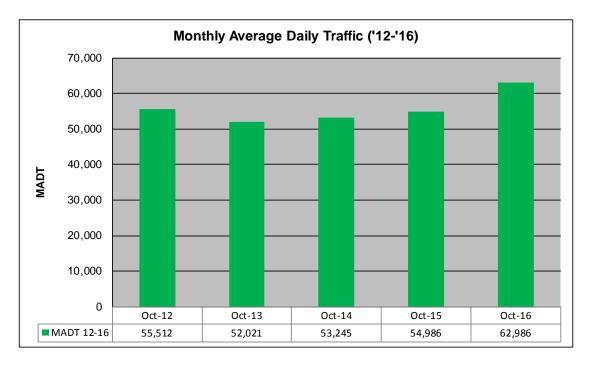
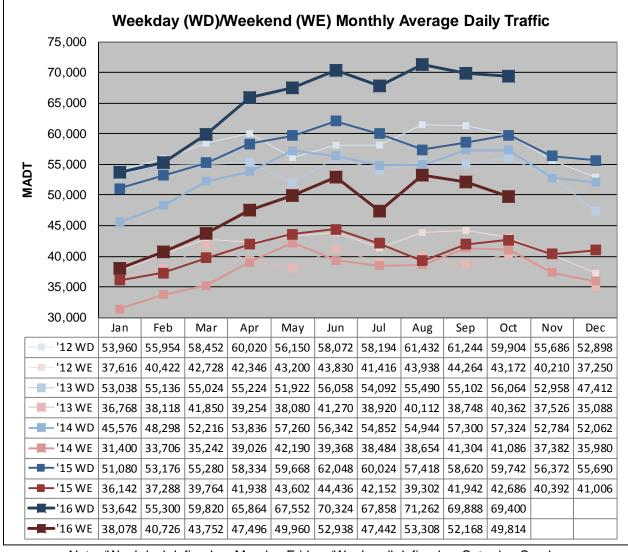
MONTHLY REPORT, STATION NO. 40 (WIM) OCTOBER 2016

Weekday (M-F) MADT: 69,400		Weekend (Sa-Su) MADT: 49,814		
Volume: 1,952,571		MADT: 62,986		
Ref Post: 126+00.677	True Mile: 127.015		Sequence No. 11537	
Location: .5 MI N OF CSAH14 (SOUTHVIEW BLVD) IN W ST PAUL				
Functional Class: Urban Principal Arterial - Other Freeways or Expressways				
County: Dakota	County: Dakota		Closest City: West St Paul	
Route: TH 52	Route Direction: N/S		Lanes: 4	
Station Measurement: VOLUME/SPEED/CLASS/WEIGHT				



Note: Increase in traffic beginning in April 2016 due to the completion of the Lafayette Bridge project (2011-2015)





Note: 'Weekday' defined as Monday-Friday, 'Weekend' defined as Saturday-Sunday

