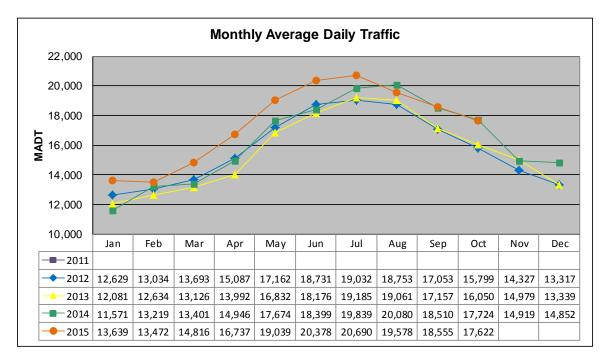
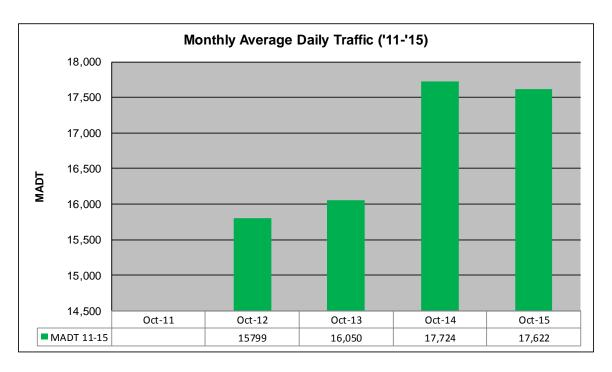
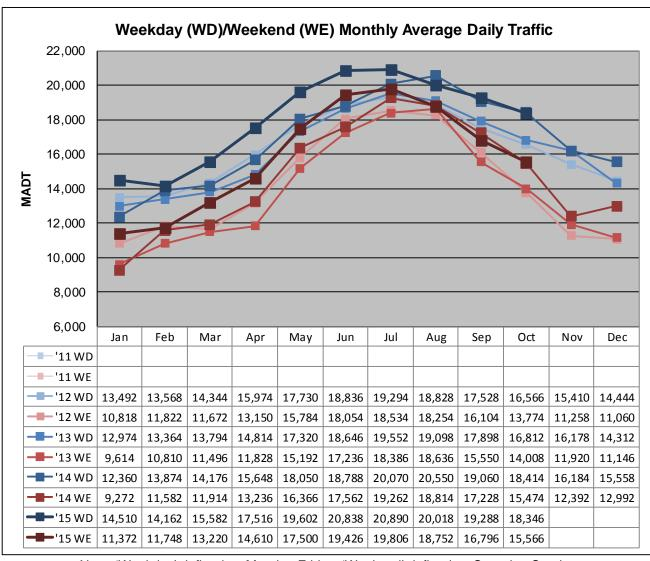
MONTHLY REPORT, STATION NO. 43 (WIM) OCTOBER 2015

Weekday (M-F) MADT: 18,346		Weekend (Sa-Su) MADT: 15,566	
Volume: 546,271		MADT: 17,622	
Ref Post: 007+00.510	True Mile: 7.323		Sequence No. 6733
Location: .3	W OF CR68 (90	TH ST S), W OF	GLYNDON
Function	nal Class: Rural	Principal Arteria	I - Other
County: Clay		Closest City: Glyndon	
Route: TH 10	Route Direction: E/W		Lanes: 4
Station Mea	surement: VOLU	ME/SPEED/CLA	ASS/WEIGHT







Note: 'Weekday' defined as Monday-Friday, 'Weekend' defined as Saturday-Sunday

