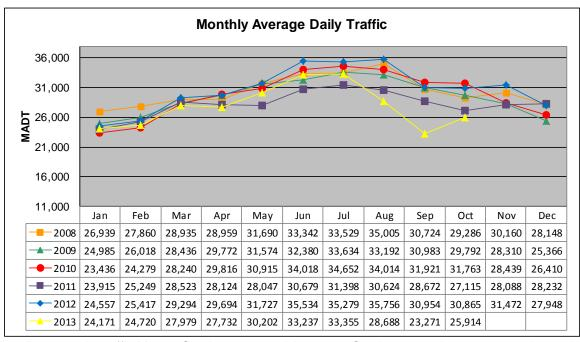
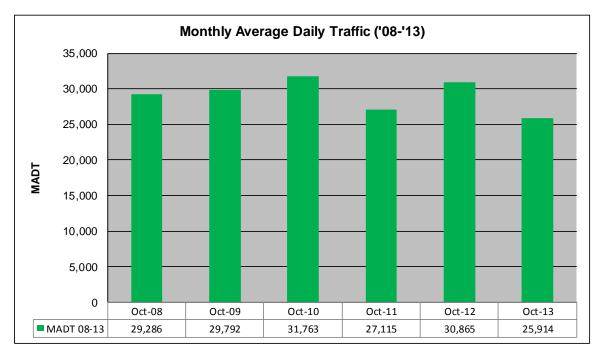
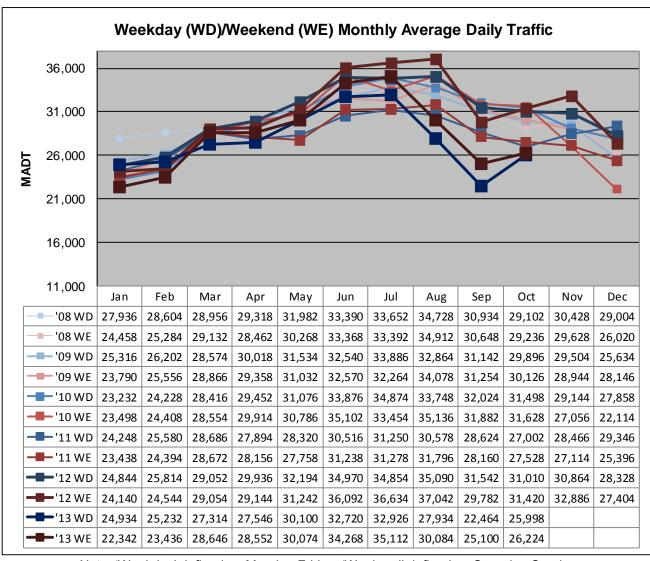
MONTHLY REPORT, STATION NO. 208 (ATR) OCTOBER 2013

| Station | Measurement: VC | LUME/SPEED/C | CLASS | |
|----------------------------|----------------------|------------------------------|-----------------------|--|
| Route: I-35 | Route Direction: N/S | | Lanes: 4 | |
| County: Steele | C | | losest City: Owatonna | |
| Functiona | l Class: Urban Pri | ncipal Arterial - I | nterstate | |
| Location | : .6 MI N OF CSA | H9, N OF OWAT | ONNA | |
| Ref Post: 046+00.100 | True Mile: 45.919 | | Sequence No. 9832 | |
| Volume: 803,338 | | MADT: 25,914 | | |
| Weekday (M-F) MADT: 25,998 | | Weekend (Sa-Su) MADT: 26,224 | | |



Note: Decrease in traffic May to October 2011 and August to October 2013 due to construction on I-35





Note: 'Weekday' defined as Monday-Friday, 'Weekend' defined as Saturday-Sunday

