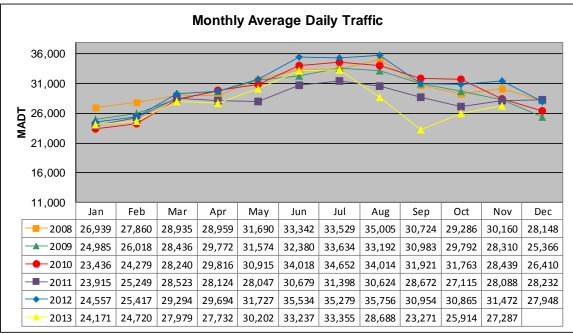
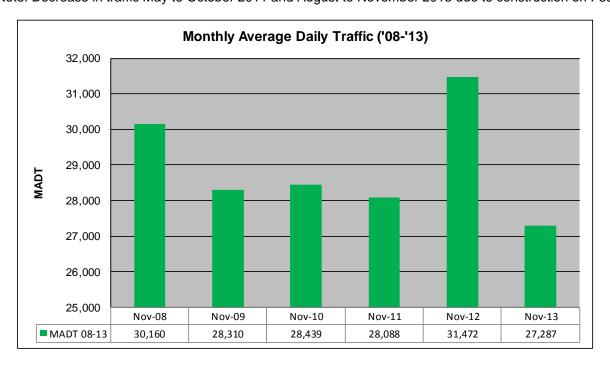
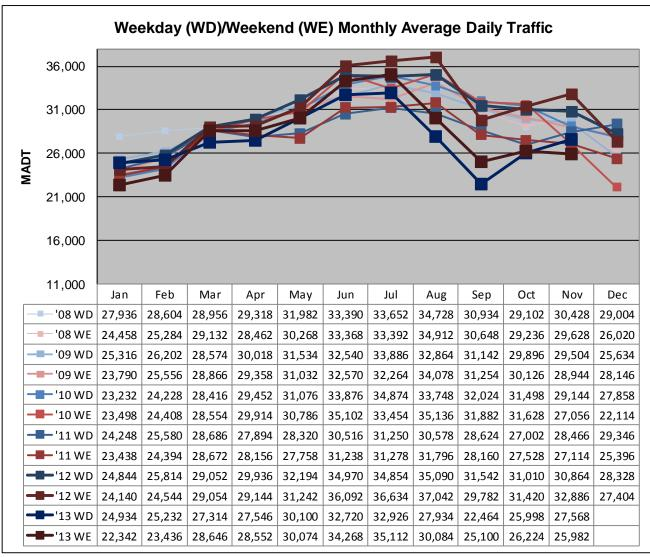
MONTHLY REPORT, STATION NO. 208 (ATR) NOVEMBER 2013

Station	Measurement: V	OLUME/SPEED)/CLASS	
Route: I-35	Route Direction: N/S		Lanes: 4	
County: Steele	CI		losest City: Owatonna	
Functiona	al Class: Urban P	rincipal Arterial	- Interstate	
Location	n: .6 MI N OF CS	AH9, N OF OW	ATONNA	
Ref Post: 046+00.100	True Mile: 45.919		Sequence No. 9832	
Volume: 818,617		MADT: 27,287		
Weekday (M-F) MADT: 27,568		Weekend (Sa-Su) MADT: 25,982		



Note: Decrease in traffic May to October 2011 and August to November 2013 due to construction on I-35





Note: 'Weekday' defined as Monday-Friday, 'Weekend' defined as Saturday-Sunday

