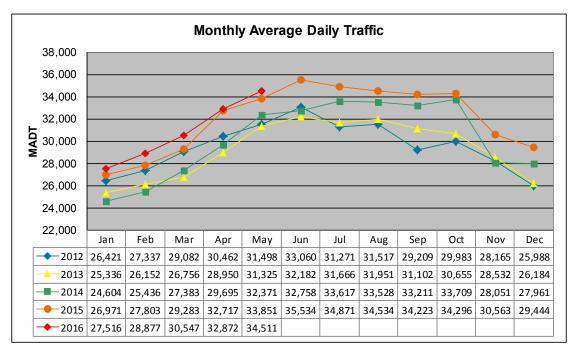
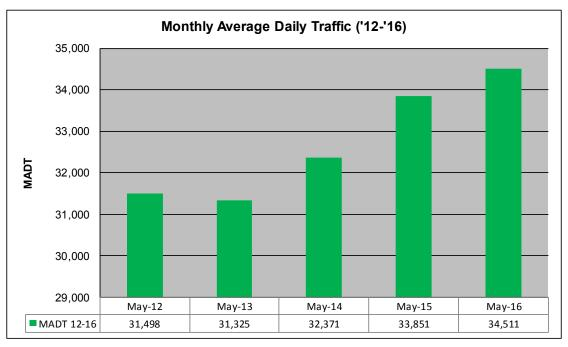
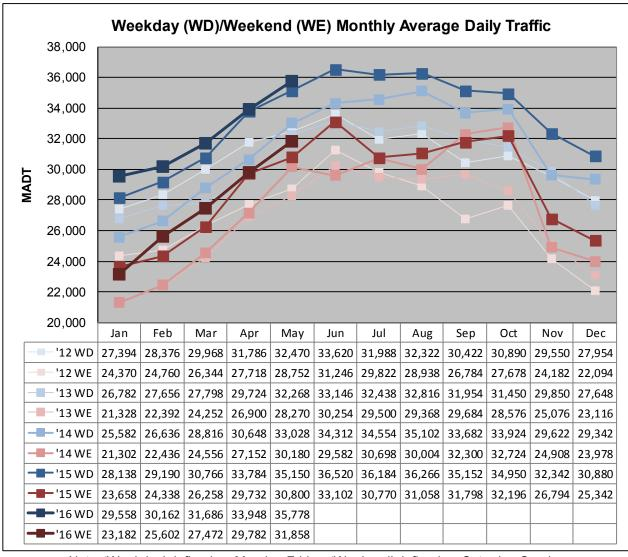
MONTHLY REPORT, STATION NO. 42 (WIM) MAY 2016

Station Measurement: VOLUME/SPEED/CLASS/WEIGHT			
Route: TH 61	Route Direction: N/S		Lanes: 4
County: Washington		Closest City: Cottage Grove	
Functional Class: Rural Principal Arterial - Other			
Location: 0.4 MI S OF TH95 (MANNING AVE S), S OF COTTAGE GROVE			
Ref Post: 119+00.644	True Mile: 119.337		Sequence No. 11128
Volume: 1,069,830		MADT: 34,511	
Weekday (M-F) MADT: 35,778		Weekend (Sa-Su) MADT: 31,858	







Note: 'Weekday' defined as Monday-Friday, 'Weekend' defined as Saturday-Sunday

