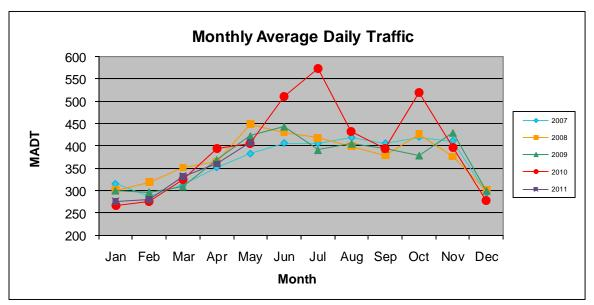
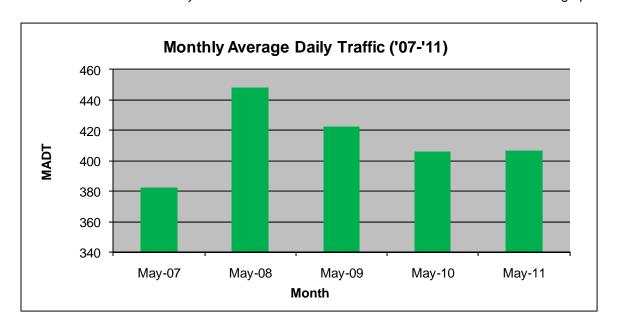
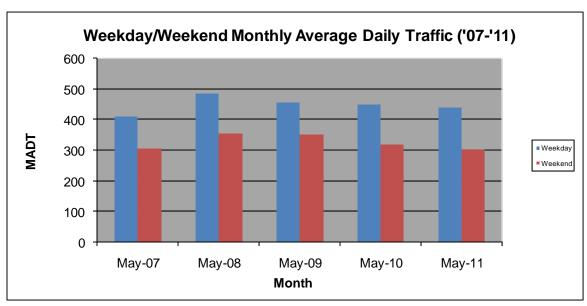
MONTHLY REPORT, STATION NO. 54 (ATR) MAY 2011

Station Measurement: VOLUME/SPEED/CLASS			
Route: CSAH 1	Route Direction: N/S		Lanes: 2
County: Dodge		Closest City: West Concord	
Location: .5 MI S OF CSAH24, W OF WEST CONCORD			
Ref Post: 011+00.440	True Mile: 11.44		Sequence No. 9818
Volume: 12,617		MADT: 407	
Weekday MADT: 440		Weekend MADT: 302	



Note: Increase in traffic June/July 2010 due to detour from TH 14 and October 2010 from hunting openers





Note: 'Weekday' defined as Monday-Friday, 'Weekend' defined as Saturday-Sunday