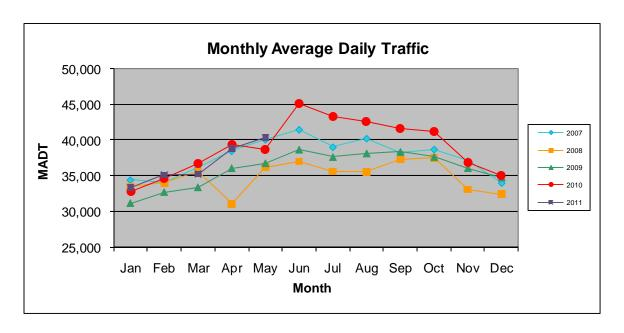
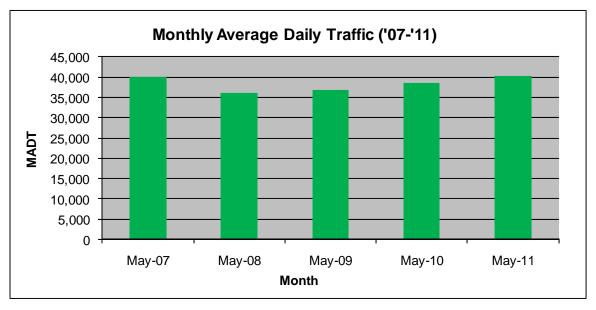
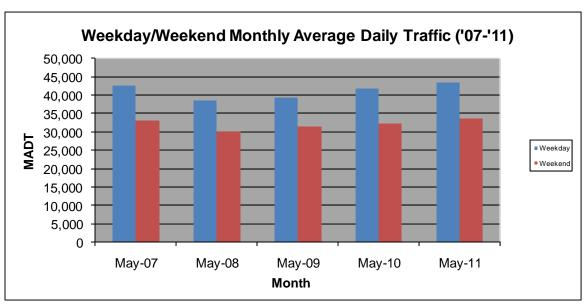
## MONTHLY REPORT, STATION NO. 365 (ATR) MAY 2011

| Statio   | n Measuremer         | nt: VOLUME/SF          | PEED              |
|--|----------------------|------------------------|-------------------|
| Route: TH 65   | Route Direction: N/S |                        | Lanes: 4          |
| County: Anoka  |                      | Closest City: Ham Lake |                   |
| Location: S OF CSAH116 (BUNKER LAKE BLVD NE) IN HAM LAKE |                      |                        |                   |
| Ref Post: 016+00.720                                     | True Mile: 18.577    |                        | Sequence No. 9867 |
| Volume: 1,250,298  |                      | MADT: 40,332           |                   |
| Weekday MADT: 43,440                                     |                      | Weekend MADT: 33,504   |                   |







Note: 'Weekday' defined as Monday-Friday, 'Weekend' defined as Saturday-Sunday