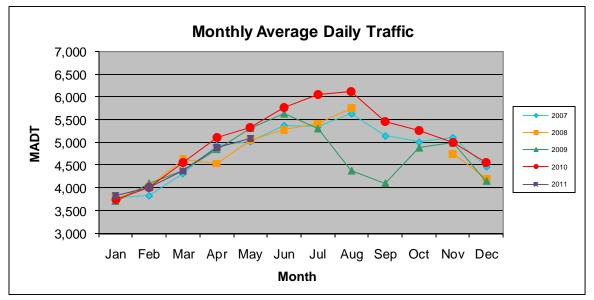
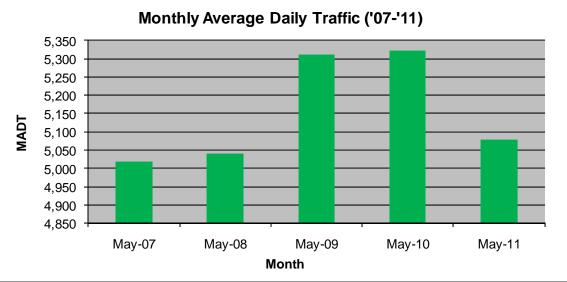
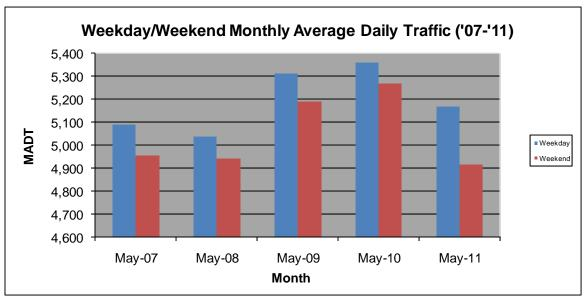
MONTHLY REPORT, STATION NO. 197 (ATR) MAY 2011

Station Measurement: VOLUME/SPEED/CLASS			
Route: TH 60	Route Direction: E/W		Lanes: 4
County: Watonwa	an	Closest City: St James	
Location: .7 MI W OF W JCT OF TH4, SW OF ST JAMES			
Ref Post: 064+00.850	True Mile: 64.929		Sequence No. 9830
Volume: 157,452		MADT: 5,079	
Weekday MADT: 5,166		Weekend MADT: 4,916	



Note: No data in September/October 2008; road closed for reconstruction... Decrease in traffic July to October 2009 due to construction on TH 4... Currently reports data from weigh-in-motion station #27





Note: 'Weekday' defined as Monday-Friday, 'Weekend' defined as Saturday-Sunday