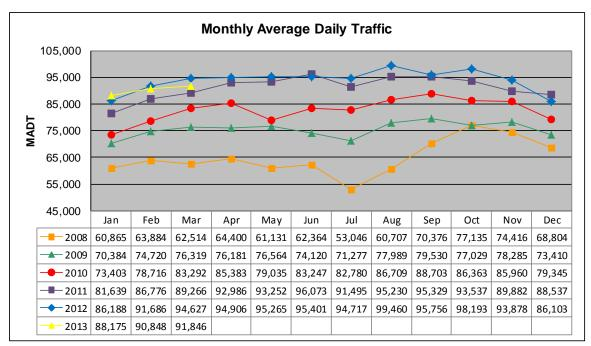
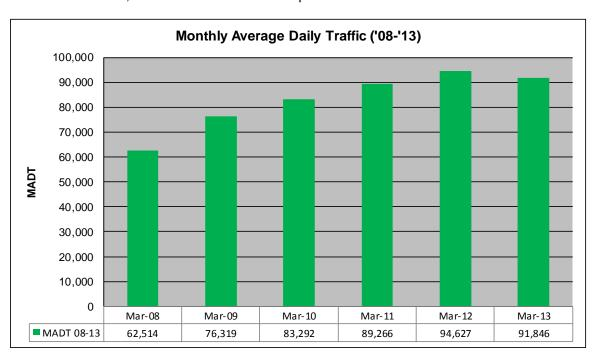
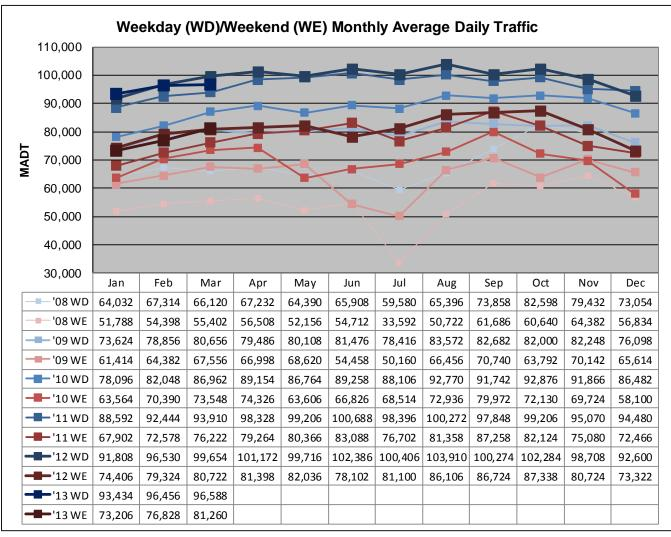
MONTHLY REPORT, STATION NO. 329 (ATR) MARCH 2013

	Station Measure	ment: VOLUME	
Route: I-35W	Route Direction: N/S		Lanes: 4
County: Hennepin		Closest City: Minneapolis	
Functiona	al Class: Urban P	rincipal Arterial -	Interstate
Location	n: AT FRANKLIN	AVE IN MINNE	APOLIS
Ref Post: 016+00.680	True Mile: 16.713		Sequence No. 9851
Volume: 2,847,231		MADT: 91,846	
Weekday (M-F) MADT: 96,588		Weekend (Sa-Su) MADT: 81,260	



Note: Decrease in traffic 2008 due to I-35W bridge collapse and construction on TH 62... Although traffic increased from August 2008 to December 2010, volumes were lower than expected due to construction on I-35W and TH 62





Note: 'Weekday' defined as Monday-Friday, 'Weekend' defined as Saturday-Sunday

