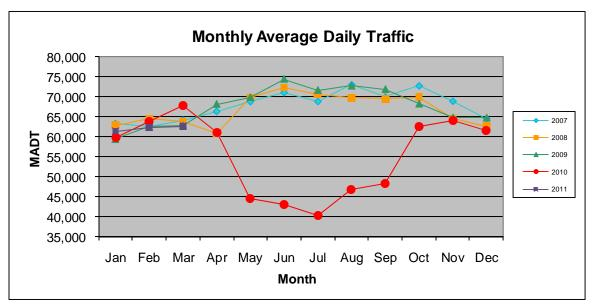
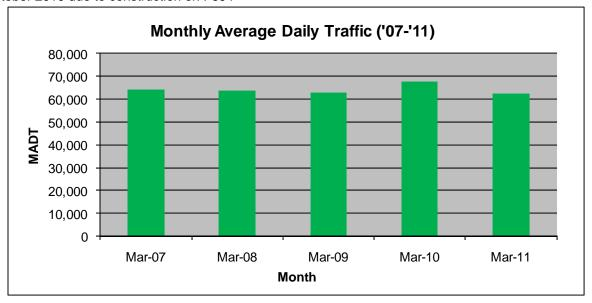
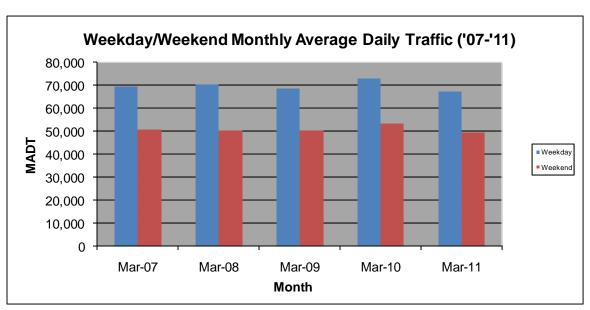
MONTHLY REPORT, STATION NO. 341 (ATR) MARCH 2011

Station Measurement: VOLUME/SPEED/CLASS				
Route: I-694	Route Direction: N/S		Lanes: 4	
County: Washingt	County: Washington		Closest City: Oakdale	
Location: S OF CSAH35 (50TH ST N) IN OAKDALE				
Ref Post: 053+00.290	True Mile: 53.237		Sequence No. 9858	
Volume: 1,939,297		MADT: 62,558		
Weekday MADT: 67,244		Weekend MADT: 49,506		



Note: Decrease in traffic April 2008 due to construction on I-694 and I-35W... Decrease in traffic April to October 2010 due to construction on I-694





Note: 'Weekday' defined as Monday-Friday, 'Weekend' defined as Saturday-Sunday