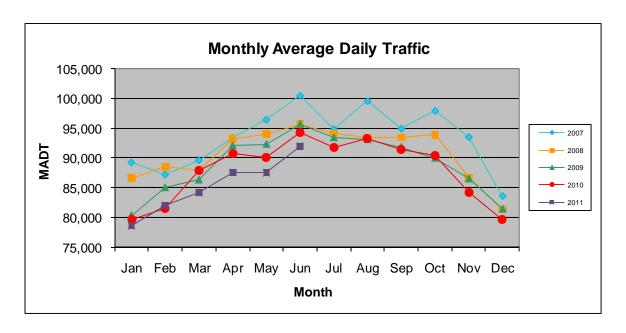
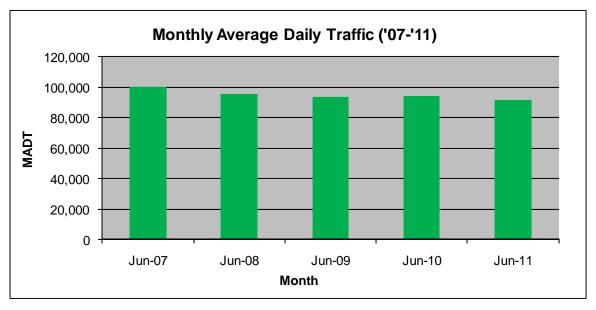
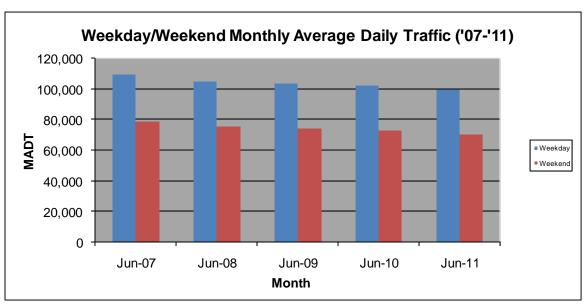
MONTHLY REPORT, STATION NO. 405 (ATR) JUNE 2011

Station Measurement: VOLUME			
Route: TH 169	Route Direction: N/S		Lanes: 4
County: Hennepin		Closest City: St Louis Park	
Location: N OF MSAS296 (CEDAR LAKE RD) IN ST LOUIS PARK			
Ref Post: 128+00.870	True Mile: 126.71		Sequence No. 9883
Volume: 2,758,104		MADT: 91,937	
Weekday MADT: 99,718		Weekend MADT: 70,182	







Note: 'Weekday' defined as Monday-Friday, 'Weekend' defined as Saturday-Sunday