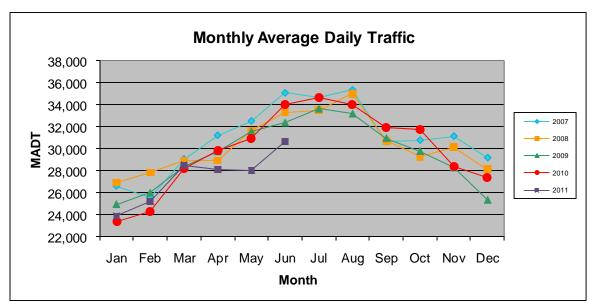
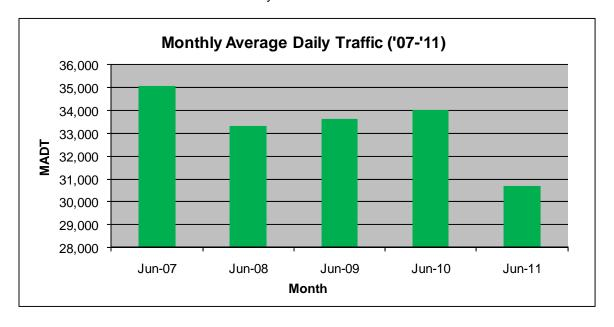
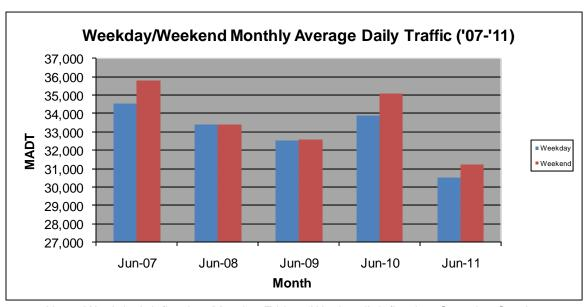
## MONTHLY REPORT, STATION NO. 208 (ATR) JUNE 2011

Station Measurement: VOLUME/SPEED/CLASS			
Route: I-35	Route Direction: N/S		Lanes: 4
County: Steele		Closest City: Owatonna	
Location: .6 MI N OF CSAH9, N OF OWATONNA			
Ref Post: 046+00.100	True Mile: 45.919		Sequence No. 9832
Volume: 920,361		MADT: 30,679	
Weekday MADT: 30,516		Weekend MADT: 31,238	



Note: Decrease in traffic May 2011 to date due to construction on I-35





Note: 'Weekday' defined as Monday-Friday, 'Weekend' defined as Saturday-Sunday