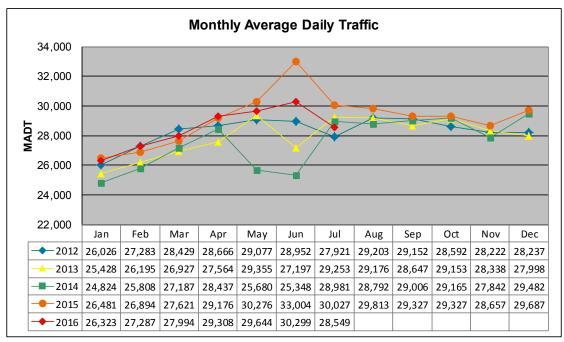
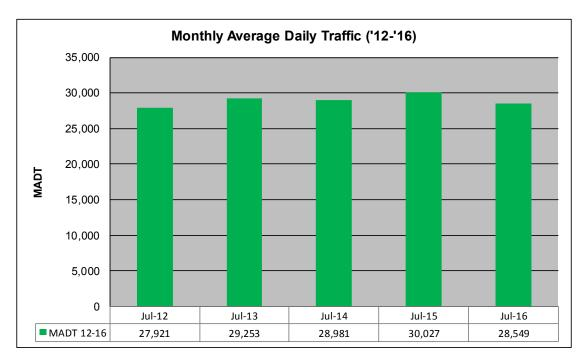
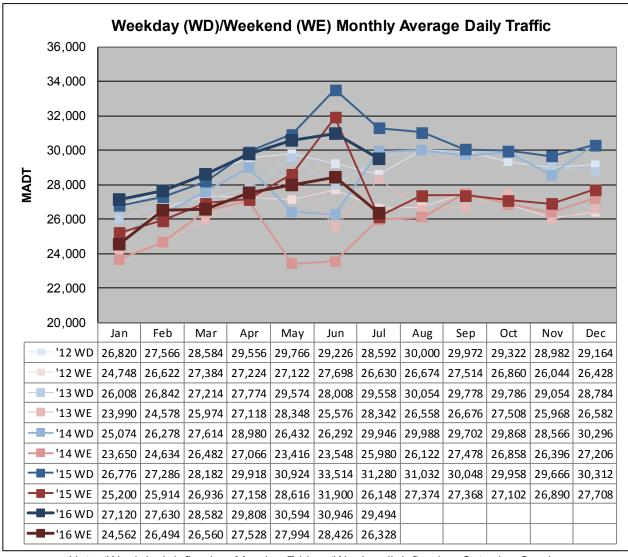
MONTHLY REPORT, STATION NO. 420 (ATR) JULY 2016

	Station Measure	ment: VOLUME	
Route: CSAH 42	Route Direction: E/W		Lanes: 6
County: Dakota		Closest City: Burnsville	
Function	onal Class: Urban	Other Principal A	rterial
Location: W O	F MSAS101 (POF	RTLAND AVE) IN	BURNSVILLE
Ref Post: 003+00.070	True Mile: 3.07		Sequence No. 9892
Volume: 885,010		MADT: 28,549	
Weekday (M-F) MADT: 29,494		Weekend (Sa-Su) MADT: 26,328	



Note: Decrease in traffic June 2013 and May/June 2014 due to construction on CSAH 42... Increase in traffic June 2015 due to detours





Note: 'Weekday' defined as Monday-Friday, 'Weekend' defined as Saturday-Sunday

