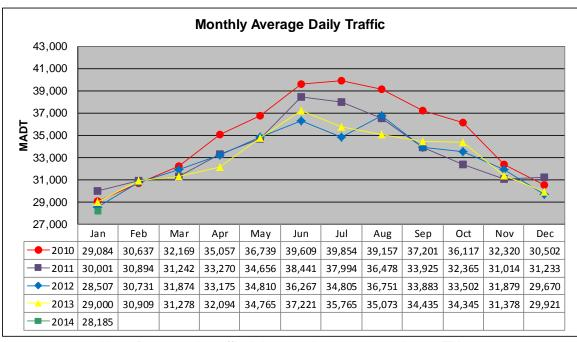
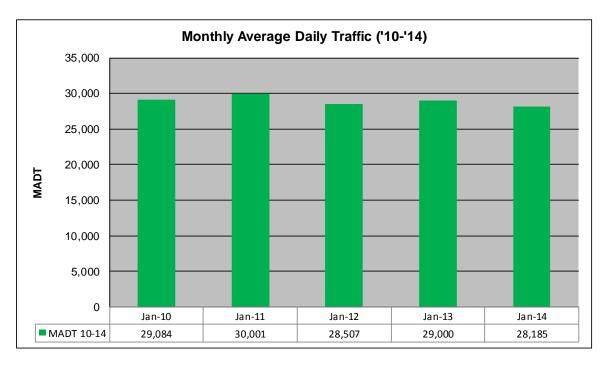
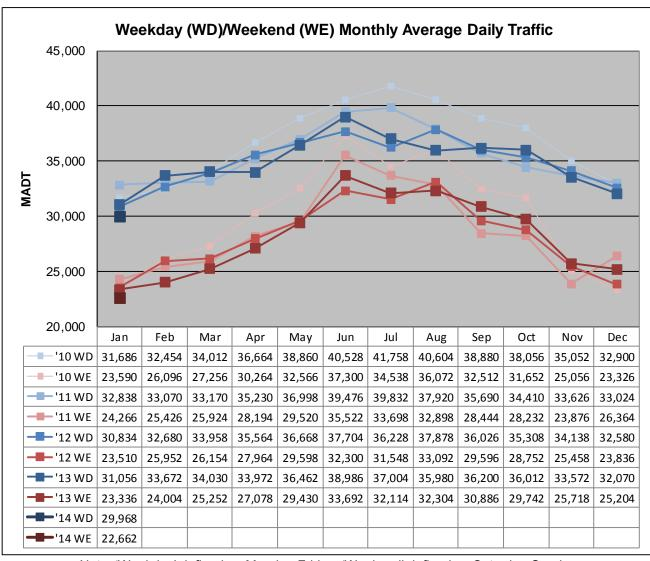
MONTHLY REPORT, STATION NO. 352 (ATR) JANUARY 2014

Station	Measurement: V	OLUME/SPEED/0	CLASS
Route: TH 10	Route Direction: E/W		Lanes: 4
County: Anoka		Closest City: Ramsey	
Functional Class: Urb	an Principal Arte	rial - Other Freew	ays or Expressways
Location: SE	OF MSAS112 (1	53RD AVE NW)	N RAMSEY
Ref Post: 218+00.450	True Mile: 220.364		Sequence No. 6790
Volume: 873,721		MADT: 28,185	
Weekday (M-F) MADT: 29,968		Weekend (Sa-Su) MADT: 22,662	



Note: Decrease in traffic July 2012 due to construction on TH 10





Note: 'Weekday' defined as Monday-Friday, 'Weekend' defined as Saturday-Sunday

