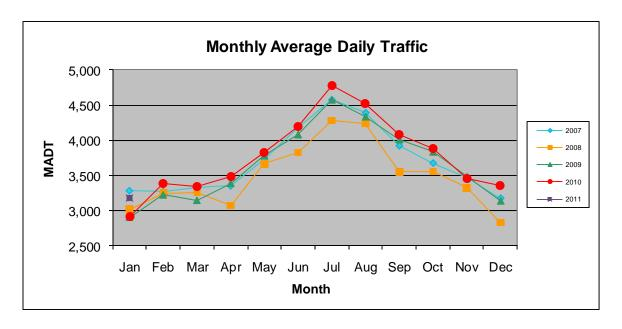
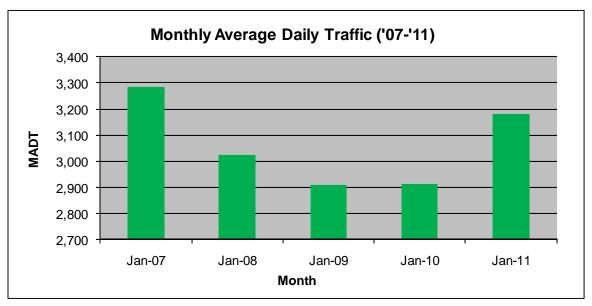
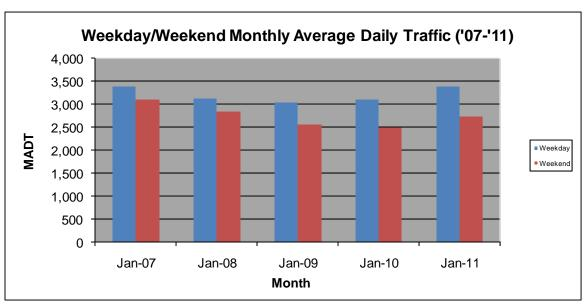
MONTHLY REPORT, STATION NO. 170 (ATR) JANUARY 2011

Station Measurement: VOLUME			
Route: TH 2	Route Direction: E/W		Lanes: 4
County: Clearwat	ter	Closest City: Bagley	
Location: W OF CSAH20, W OF BAGLEY			
Ref Post: 083+00.956	True Mile: 83.397		Sequence No. 6725
Volume: 98,573		MADT: 3,180	
Weekday MADT: 3,392		Weekend MADT: 2,730	







Note: 'Weekday' defined as Monday-Friday, 'Weekend' defined as Saturday-Sunday