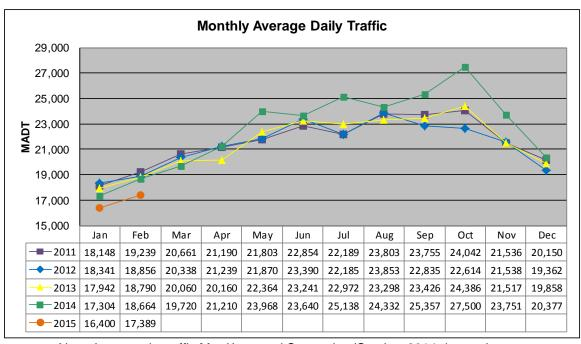
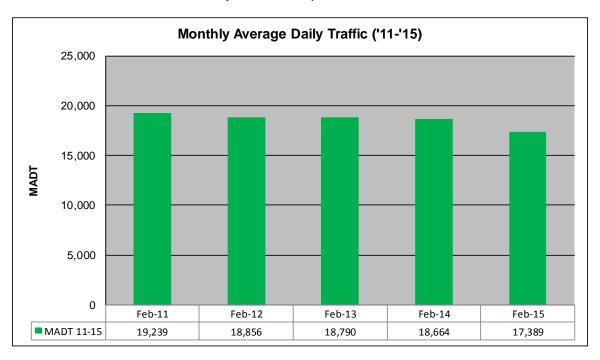
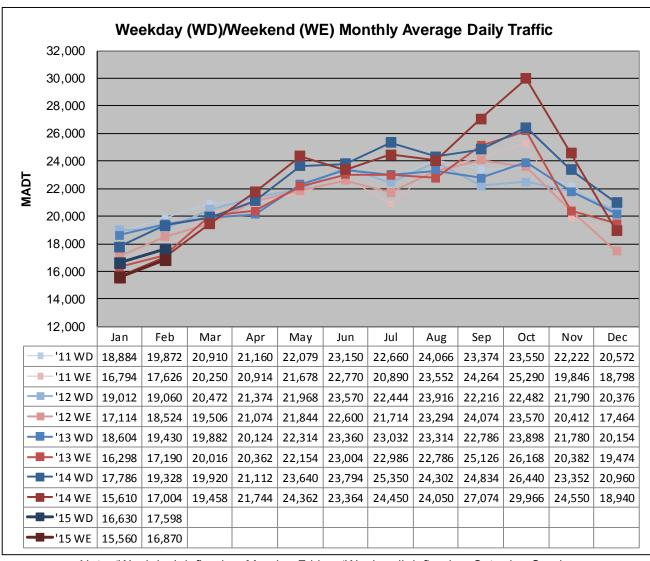
MONTHLY REPORT, STATION NO. 353 (ATR) FEBRUARY 2015

Weekday (M-F) MADT: 17,598		Weekend (Sa-Su) MADT: 16,870	
Volume: 486,905		MADT: 17,389	
Ref Post: 096+00.670	True Mile: 96.198		Sequence No. 6788
Location: W	OF CR59 (DELA	WARE AVE), W	OF JORDAN
Functional Class: Rural Principal Arterial - Other			
County: Scott		Closest City: Jordan	
Route: TH 169	Route Direction: N/S		Lanes: 4
Station	Measurement: V	OLUME/SPEED	/CLASS



Note: Increase in traffic May/June and September/October 2014 due to detours





Note: 'Weekday' defined as Monday-Friday, 'Weekend' defined as Saturday-Sunday

