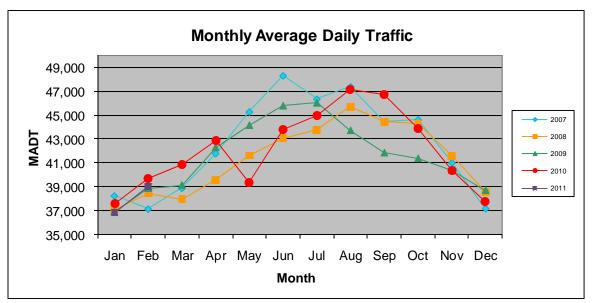
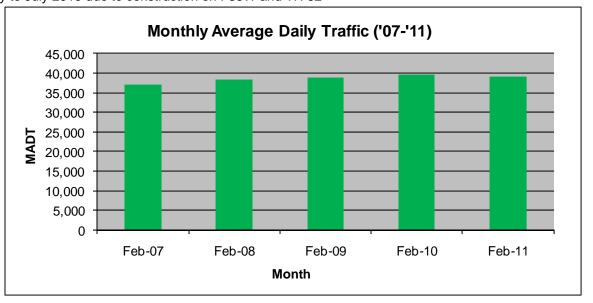
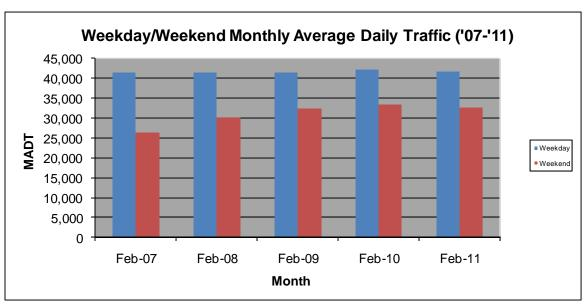
MONTHLY REPORT, STATION NO. 335 (ATR) FEBRUARY 2011

Station Measurement: VOLUME/SPEED/CLASS			
Route: I-35W	Route Direction: N/S		Lanes: 4
County: Anoka		Closest City: Blaine	
Location: W OF CR53 (SUNSET AVE NE) IN BLAINE			
Ref Post: 033+00.752	True Mile: 33.787		Sequence No. 9853
Volume: 1,091,634		MADT: 38,987	
Weekday MADT: 41,564		Weekend MADT: 32,520	



Note: Decrease in traffic 2008-2009 due to I-35W bridge collapse and construction \dots Decrease in traffic May to July 2010 due to construction on I-35W and TH 62





Note: 'Weekday' defined as Monday-Friday, 'Weekend' defined as Saturday-Sunday