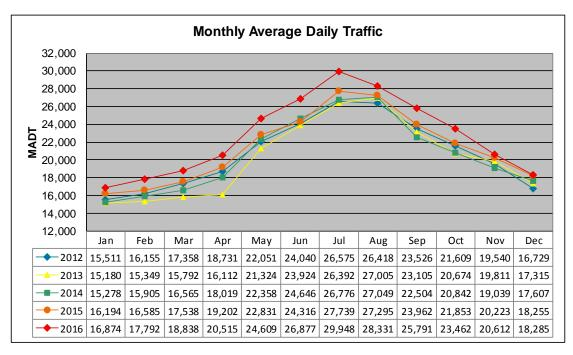
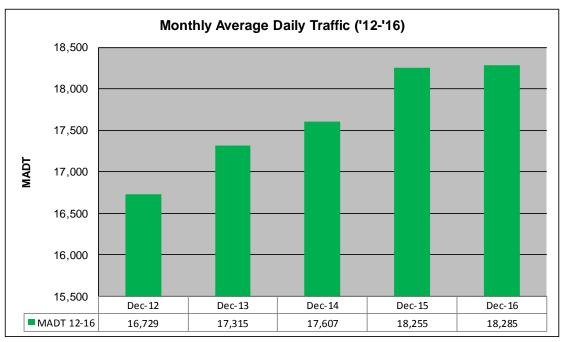
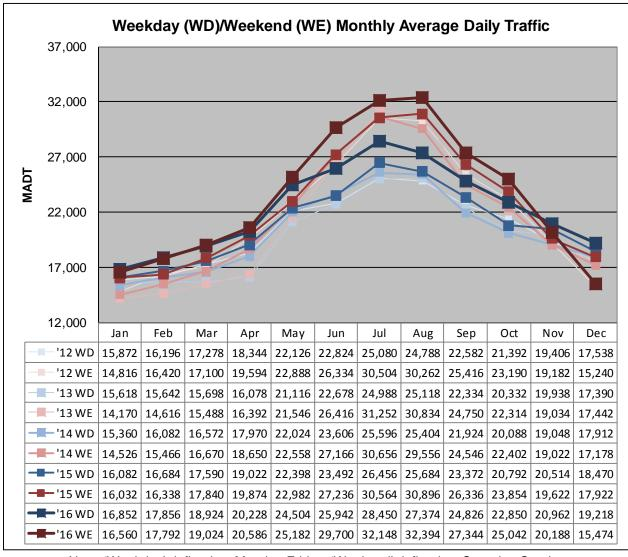
MONTHLY REPORT, STATION NO. 187 (ATR) DECEMBER 2016

Station I	Measurement: V0	DLUME/SPEED	/CLASS	
Route: TH 10	Route Direction: N/S		Lanes: 4	
County: Benton			Closest City: Rice	
Function	nal Class: Rural F	Principal Arterial	- Other	
Location: .8	MIS OF CR40 (155TH ST NW),	N OF RICE	
Ref Post: 160+00.404	True Mile: 163.637		Sequence No. 6775	
Volume: 566,842		MADT: 18,285		
Weekday (M-F) MADT: 20,962		Weekend (Sa-Su) MADT: 20,188		







Note: 'Weekday' defined as Monday-Friday, 'Weekend' defined as Saturday-Sunday

