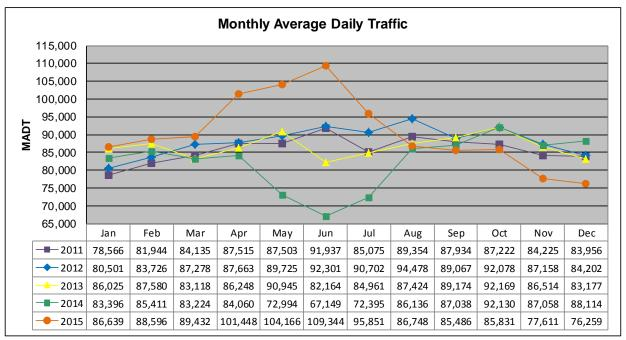
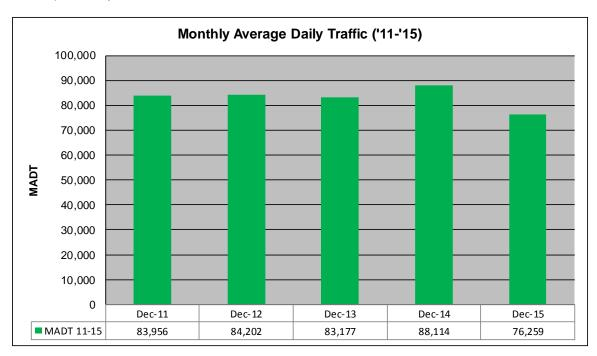
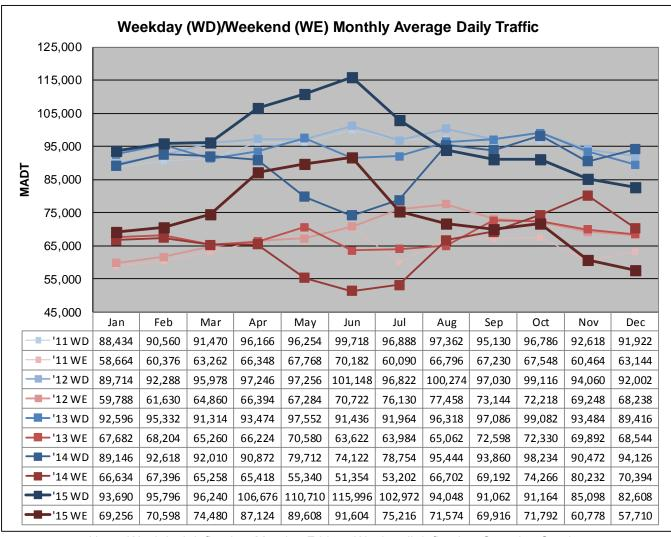
MONTHLY REPORT, STATION NO. 405 (ATR) DECEMBER 2015

Station Measurement: VOLUME				
Route: TH 169	Route Direction: N/S		Lanes: 4	
County: Hennepin	n C		osest City: St Louis Park	
Functional Class: Urban Principal Arterial - Other Freeways or Expressways				
Location: N OF MSAS296 (CEDAR LAKE RD) IN ST LOUIS PARK				
Ref Post: 128+00.870	True Mile: 126.71		Sequence No. 9883	
Volume: 2,364,028		MADT: 76,259		
Weekday (M-F) MADT: 82,608		Weekend (Sa-Su) MADT: 57,710		



Note: Decrease in traffic June to August 2013, May to July 2014, and December 2015 due to construction on TH 169... Increase in traffic April to July 2015 due to detour from TH 100





Note: 'Weekday' defined as Monday-Friday, 'Weekend' defined as Saturday-Sunday

