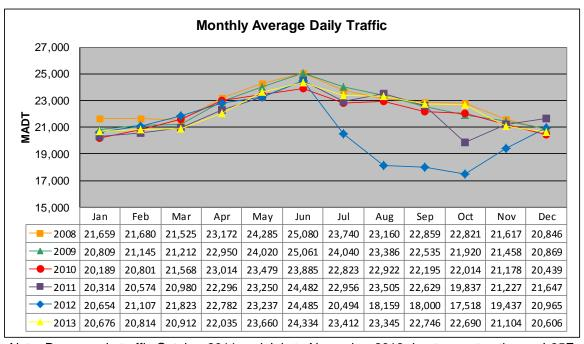
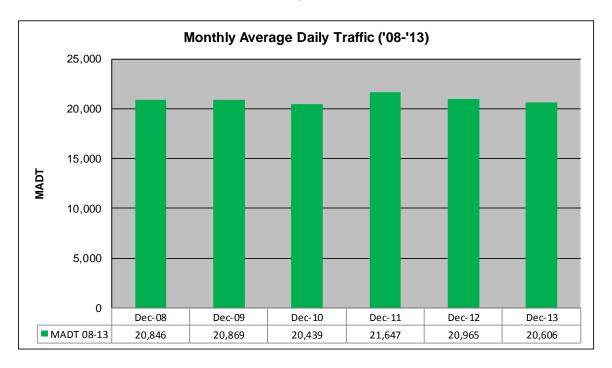
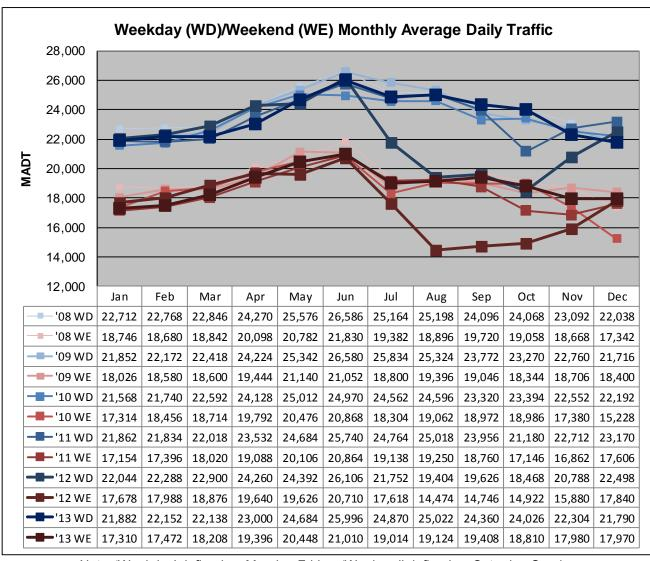
## MONTHLY REPORT, STATION NO. 425 (ATR) DECEMBER 2013

Station Measurement: VOLUME/SPEED/CLASS			
Route: CSAH 32	Route Direction: E/W		Lanes: 4
County: Dakota		Closest City: Eagan	
Functional Class: Urban Minor Arterial			
Location: W OF MSAS109 (JOHNNY CAKE RIDGE RD) IN EAGAN			
Ref Post: 004+00.840	True Mile: 4.84		Sequence No. 9896
Volume: 638,800		MADT: 20,606	
Weekday (M-F) MADT: 21,790		Weekend (Sa-Su) MADT: 17,970	



Note: Decrease in traffic October 2011 and July to November 2012 due to construction on I-35E





Note: 'Weekday' defined as Monday-Friday, 'Weekend' defined as Saturday-Sunday

