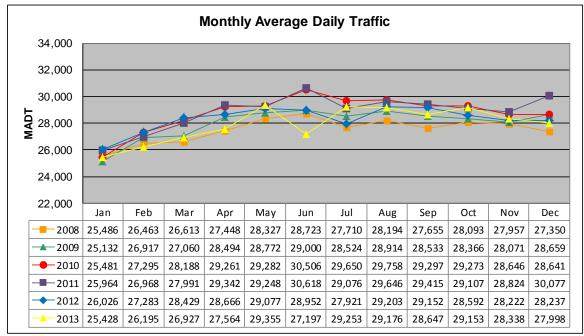
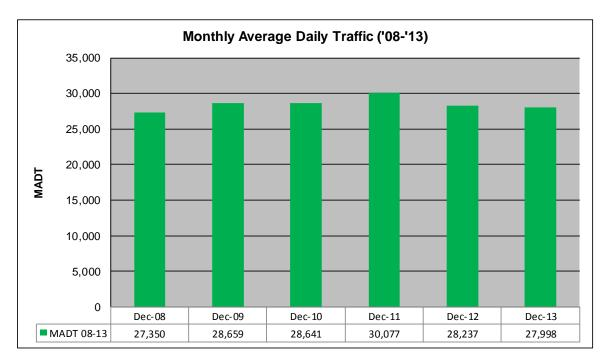
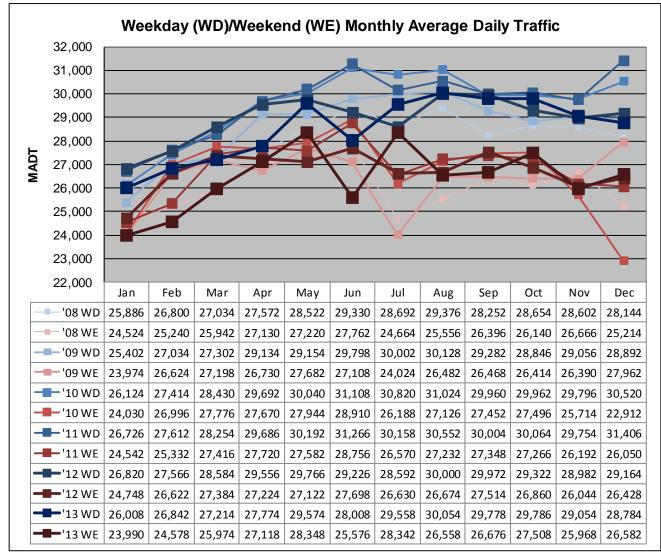
## MONTHLY REPORT, STATION NO. 420 (ATR) DECEMBER 2013

	Station Measure	ment: VOLUME		
Route: CSAH 42	Route Direction: E/W		Lanes: 6	
County: Dakota	С		Closest City: Burnsville	
Function	nal Class: Urban	Other Principal	Arterial	
Location: W OF	MSAS101 (POF	RTLAND AVE) IN	I BURNSVILLE	
Ref Post: 003+00.070	True Mile: 3.07		Sequence No. 9892	
Volume: 867,934		MADT: 27,998		
Weekday (M-F) MADT: 28,784		Weekend (Sa-Su) MADT: 26,582		



Note: Decrease in traffic June 2013 due to construction on CSAH 42





Note: 'Weekday' defined as Monday-Friday, 'Weekend' defined as Saturday-Sunday

