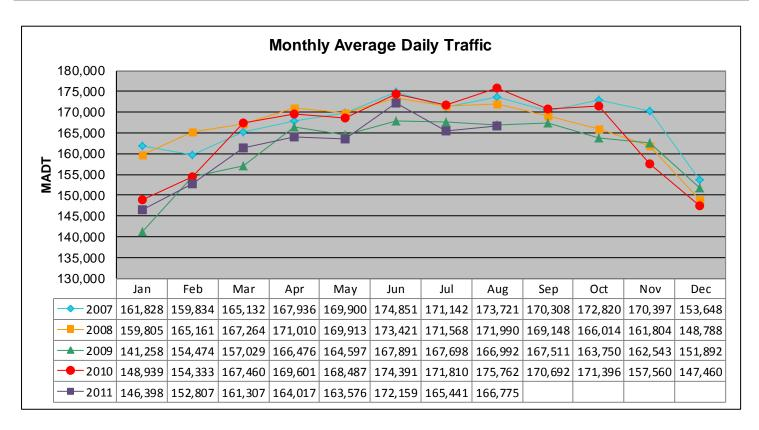
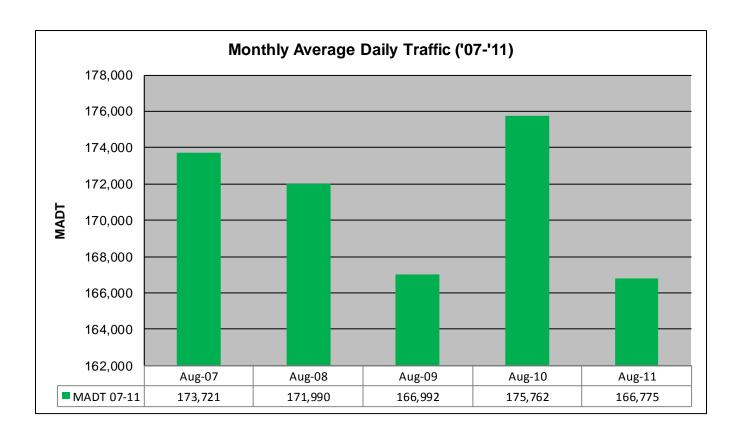
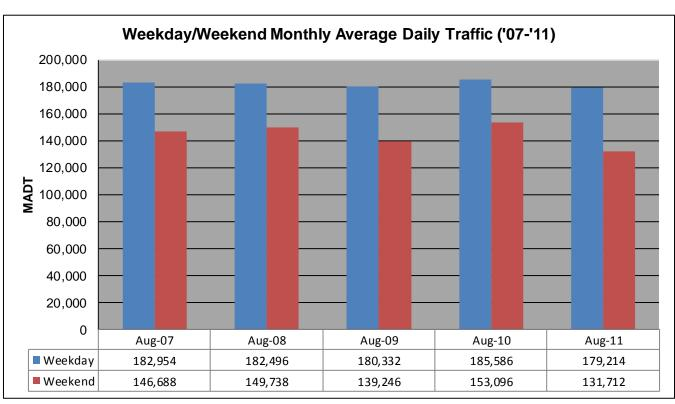
MONTHLY REPORT, STATION NO. 321 (ATR) AUGUST 2011

,	Station Measure	ment: VOLUME	
Route: I-494	Route Direction: E/W		Lanes: 6
County: Hennepin		Closest City: Bloomington	
Functional	Class: Urban P	rincipal Arterial - Ir	nterstate
Locat	ion: W OF I-35V	IN BLOOMINGT	ON
Ref Post: 005+00.600	True Mile: 5.605		Sequence No. 9846
Volume: 5,170,033		MADT: 166,775	
Weekday (M-F) MADT: 179,214		Weekend (Sa-Su) MADT: 131,712	



Note: Decrease in traffic October to November 2008 and January to August 2009 due to construction on I-494





Note: 'Weekday' defined as Monday-Friday, 'Weekend' defined as Saturday-Sunday