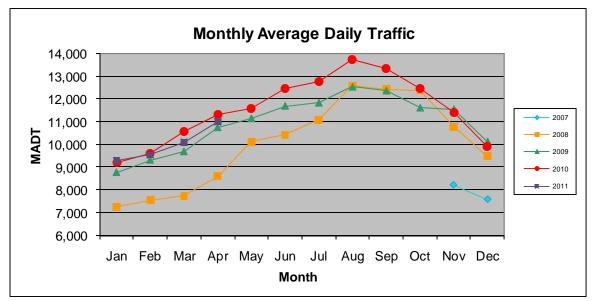
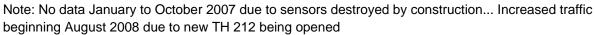
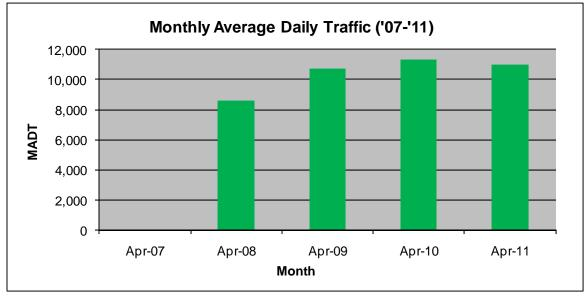
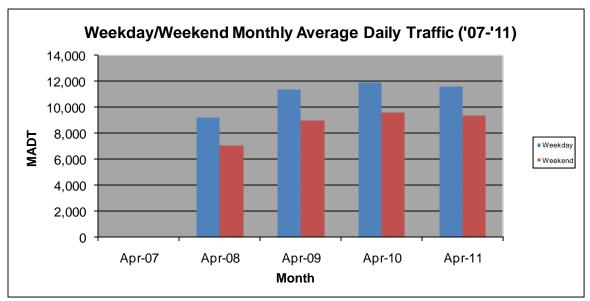
MONTHLY REPORT, STATION NO. 381 (ATR) APRIL 2011

Station Measurement: VOLUME/SPEED/CLASS			
Route: TH 212	Route Direction: E/W		Lanes: 2
County: Carver		Closest City: Cologne	
Location: 1.7 MI W OF CSAH51, W OF COLOGNE			
Ref Post: 133+00.500	True Mile: 133.195		Sequence No. 9870
Volume: 329,572		MADT: 10,986	
Weekday MADT: 11,620		Weekend MADT: 9,372	









Note: 'Weekday' defined as Monday-Friday, 'Weekend' defined as Saturday-Sunday