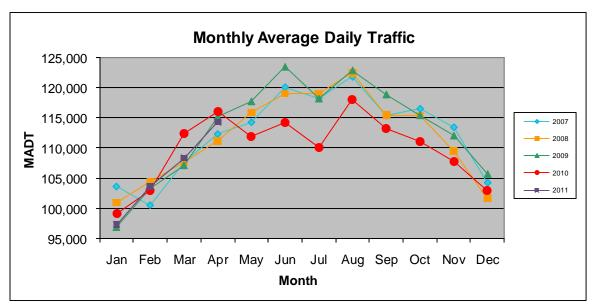
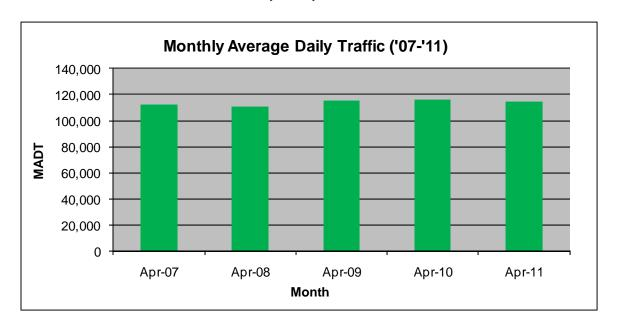
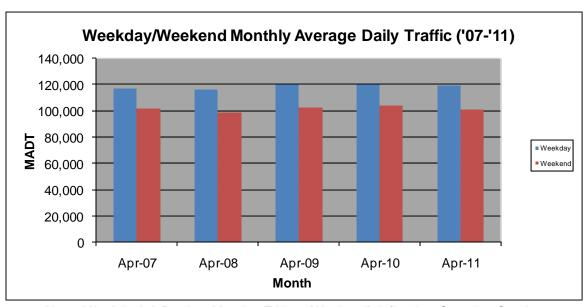
MONTHLY REPORT, STATION NO. 342 (ATR) APRIL 2011

Station Measurement: VOLUME				
Route: I-94	Route Direction: E/W		Lanes: 6	
County: Hennep	ounty: Hennepin		Closest City: Maple Grove	
Location: S OF CR30 (93RD AVE N) IN MAPLE GROVE				
Ref Post: 214+00.030	True Mile: 214.71		Sequence No. 9859	
Volume: 3,429,276		MADT: 114,309		
Weekday MADT: 119,406		Weekend MADT: 100,868		



Note: Decrease in traffic May to July 2010 due to construction on I-94





Note: 'Weekday' defined as Monday-Friday, 'Weekend' defined as Saturday-Sunday