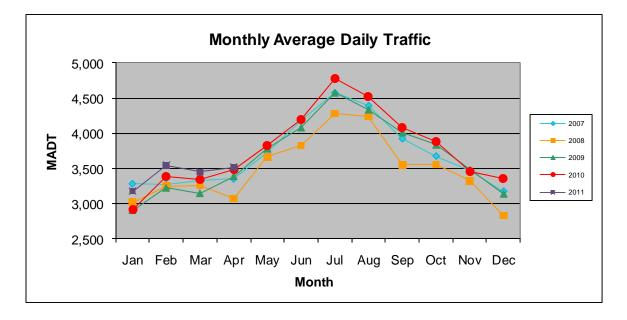
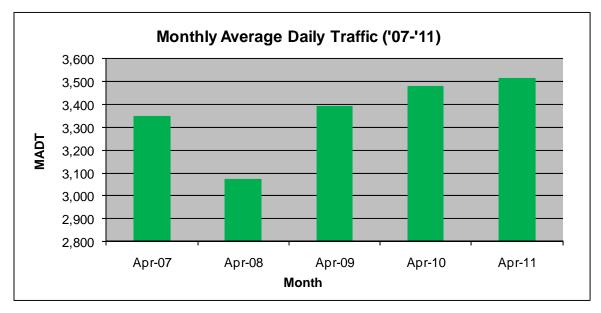
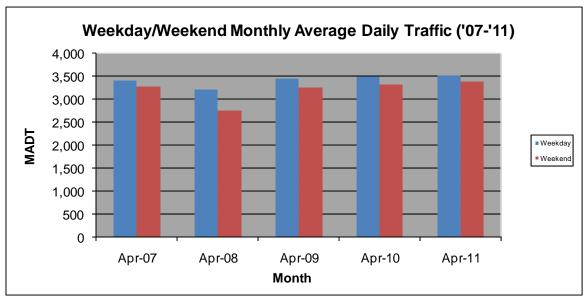
MONTHLY REPORT, STATION NO. 170 (ATR) APRIL 2011

Station Measurement: VOLUME				
Route: TH 2	Route Direction: E/W		Lanes: 4	
County: Clearwat	County: Clearwater		Closest City: Bagley	
Location: W OF CSAH20, W OF BAGLEY				
Ref Post: 083+00.956	True Mile: 83.397		Sequence No. 6725	
Volume: 105,521		MADT: 3,517		
Weekday MADT: 3,524		Weekend MADT: 3,382		







Note: 'Weekday' defined as Monday-Friday, 'Weekend' defined as Saturday-Sunday